COUNTY OF SAN MATEO PLANNING AND BUILDING DEPARTMENT

DATE: April 20, 2023

TO: Zoning Hearing Officer

FROM: Planning Staff

SUBJECT: Consideration of a Use Permit Renewal, pursuant to Section 6512.6 of the

Zoning Regulation, to allow the continued operation of an existing wireless telecommunications facility operated by AT&T Mobility. The project site is located at 3001 Edgewood Road in the unincorporated Redwood City area

of San Mateo County.

County File Number: PLN 2004-00106 (AT&T)

PROPOSAL

The project applicant, Kathryn Leal of Epic Wireless, proposes on behalf of AT&T to renew an existing Use Permit (PLN 2004-00106) to allow the continued operation of a wireless telecommunication facility located on a PG&E tower at 3001 Edgewood Road near the intersection of Edgewood Road and Interstate 280.

RECOMMENDATION

 That the Zoning Hearing Officer approve the Use Permit Renewal, County File No. PLN 2004-00106 by making the required findings and adopting the conditions of approval listed in Attachment A.

BACKGROUND

Report Prepared By: Tiare Peña, Project Planner; Tpena@smcgov.org

Applicant: Kathryn Leal of Epic Wireless for AT&T Mobility

Owner: PSA Institutional Partners, LP

Public Notification: Ten (10) day advanced notification for the hearing was mailed to property owners within 300 feet of the project parcel and a notice for the hearing posted in a newspaper San Mateo Times.

Location: 3001 Edgewood Road, near intersection of Edgewood Road and Interstate 280 (Pulgas Ridge Open Space Preserve)

APN(s): 050-470-090

Size: 284 acres

Existing Zoning: R-E/S-11 (Residential Estates/Minimum Parcel Size 1-5 acres)

General Plan Designation: Public Recreation

Sphere-of-Influence: San Carlos

Existing Land Use: PG&E transmission tower and cellular facilities

Water Supply: N/A

Sewage Disposal: N/A

Flood Zone: FEMA Flood Insurance Rate Map designation indicates parcel as Zone X,

Community Panel No. 06081C0285E, dated October 16, 2012.

Environmental Evaluation: The project is categorically exempt pursuant to §15301, Class 1, of the California Environmental Quality Act (CEQA) Guidelines for the continued operation of existing public or private facilities involving no physical changes or expansion of use.

Setting: The project site is located near the intersection of Edgewood Road and Interstate 280 and is within the I-280 Junipero Serra State Scenic Corridor. Access to the facility is from an improved access road off Edgewood Road through an existing park and ride area. The site contains an existing 118'-6" tall PG&E tower structure with three existing cellular carriers: AT&T (applicant), Metro PCS, and Sprint/Nextel. The existing PG&E tower is visible from I-280 and Edgewood Road.

Chronology:

<u>Date</u>		Action
March 9, 2004	-	Application for telecommunications facility received.
October 13, 2004	-	PLN2004-00106 approved at Planning Commission Public Hearing.
May 23, 2012	-	Renewal and Major Amendment of PLN2004-00106 approved at Planning Commission Public Hearing.
December 18, 2019	-	Minor amendment to remove and replace three antennas and mechanical cabinet approved under the Federal Exemption Act.

September 6, 2022 - Application for use permit renewal with no amendments

received and deemed complete.

April 6, 2023 - Zoning Hearing Officer public hearing.

DISCUSSION

A. KEY ISSUES

1. Conformance with the San Mateo County General Plan

The proposal has been reviewed against and found to be consistent with all applicable General Plan (GP) Policies. The applicable GP policies are listed and discussed below.

Visual Quality Policies

Policies 4.14 (*Appearance of New Development*), 4.20 (*Utility Structures*) and 4.21 (*Scenic Corridors*) seek to promote and enhance good design, site relationships and other aesthetic considerations including minimizing the appearance of utilities in scenic corridors.

AT&T's existing 361 sq. ft. ground equipment lease area is enclosed by 6'-0" tall wood fencing, is located under the PG&E tower, and is not significantly visible from public viewpoints. The ground equipment cabinet is located within an existing cabinet. There are three existing cell carriers currently located on the PG&E tower. Staff believes the project, as proposed and conditioned, will not have any significant visible impacts from the scenic corridor or the surrounding area.

General Land Use

Policy 7.16 (*Land Use Objectives for Urban Areas*) seeks to maximize the efficiency of public facilities, services, and utilities. The telecommunications facility will increase the existing facility's capacity and network coverage to the surrounding area without introducing new towers or poles to the area that would increase the visual and scenic quality of the area.

2. Compliance with Zoning Regulations

The project site is located within the R-E/S-11 (Residential Estates/Minimum Parcel Size 1 to 5 acres) Zoning District. The proposed amendment complies with the development criteria set forth by the County Zoning Regulations for the R-E/S-11 District as evidenced by the following chart:

		Required	Existing			
Minimum Front Setback	Yard	20 ft.	No Change*			
Minimum Side Yard Set	back	10 ft.	No Change*			
Minimum Rear Setback	Yard	20 ft.	No Change*			
Maximum Height		36 ft.	66'-2"			
*Existing PG&E tower.						

The maximum allowed height limit in the R-E/S-11 District is 36 feet. Section 6405 of the County Zoning Regulations allows a height exception for towers, radio towers, and similar structures to be built and used to a greater height than the limit established for the surrounding zoning district upon securing a use permit. The antennas were approved to exceed the height to a maximum of 66'-2" at the May 23, 2012 Planning Commission Public Hearing

3. Conformance with Wireless Telecommunication Facilities Ordinance

According to Section 6512.6 of the Wireless Telecommunication Facilities Ordinance, existing facilities built prior to January 9, 2009, are subject to the provisions of the Ordinance related to new facilities. Staff has reviewed the project against the provisions of the Wireless Telecommunication Facilities Ordinance and determined that the project complies with the applicable standards

discussed below.

a. Development and Design Standards

Section 6512.2.B prohibits wireless facilities from being located in residentially zoned areas, unless the applicant demonstrates that no other site allows feasible or adequate capacity and coverage. Evidence shall include an alternative site analysis within 2.5 miles of the proposed facility.

The existing AT&T facility has been in operation since its establishment in 2004 Furthermore, a radio frequency (RF) report prepared by Waterford Consultants dated July 11, 2022 (Attachment XXX) has determined that the facility would not exceed any emission limits allowed by the Federal Communications Commission (FCC). Specifically at accessible levels the maximum emission levels is 43.1345% of FCC

Section 6512.2.C prohibits wireless telecommunication facilities from being located in areas where co-location on existing facilities would provide equivalent coverage with less environmental impact.

The facility was established under use permit approval in 2004 and has been in operation ever since. Two other service providers, Metro PCS and Sprint/Nextel are co-located on the PG&E tower. The radio frequency report prepared by Waterford Consulting included a cumulative analysis of the cellular facilities at this subject location, and concluded that the total cumulative emission limits does not exceed the limits allowed by the FCC.

Section 6512.2.D requires wireless telecommunication facilities to be constructed so as to accommodate and be made available for co-location unless technologically infeasible.

As mentioned previously, there are a total of three cellular carriers collocated at the subject site (AT&T, Metro PCS, and Sprint/Nextel). Because of the limited space on the tower available for a new cellular service provider to collocate it would be difficult for a new facility to collocate at the project site.

Section 6512.2.E - G seek to minimize and mitigate visual impacts from public views by ensuring appropriate vegetative screening, painting of equipment, or other methods of blending equipment in with the surrounding environment are implemented and require facilities to be constructed of non-reflective materials.

While the AT&T facility is located on a PG&E tower within the Junipero Serra State Scenic Corridor and is visible from Edgewood Road and Interstate 280, staff believes that the visual impacts from the facility's proposed modifications will not be overly dominant when viewed in the context of the existing 118'-6" tall PG&E tower. To further ensure any visual impacts are minimized, a condition has been included to require that all equipment be painted n appropriate color to match the existing PG&E tower and surrounding area, and to be of non-reflective materials and/or color.

Section 6512.2.H requires compliance with the underlying zoning district.

Refer to Section A.2 above (Zoning Regulations) for further discussion.

Compliance with Conditions of Last Approval

Staff has reviewed the previous Use Permit conditions of approval for AT&T-Mobility (PLN 2004-00106), last approved May 23, 2012, and has determined that AT&T Mobility is in compliance with all previous conditions, see Attachment F of this report. No physical changes are proposed as part of the renewal. Previous conditions that remain relevant, are included in Attachment A of this staff report.

4. Compliance with Use Permit Findings

In order to approve the use permit to allow the installation and operation of this facility, the Zoning Hearing Officer must make the following findings:

a. That the establishment, maintenance and/or conducting of the proposed use will not, under the circumstances of this particular case, be detrimental to the public welfare or injurious to property or improvements in said neighborhood.

The Facility has been in operation since 2004 with no reported complaints from the surrounding community. The antennas will continue to be located on the existing PG&E tower and are not accessible to the general public due to limited access to the site (i.e. locked gate). According to the Radio Frequency Analysis (Attachment E) the site will comply with Federal Communications Commission (FCC) guidelines limiting public exposure to radio frequency energy. The measured public exposure level for this project indicates that the facility, coupled with the existing ambient conditions, will generate exposure levels that are 43.1345% of the FCC's public exposure limit for a person at ground level. The facility does not introduce any significant noise, odor, or light impacts and, as such, will not be detrimental to the public welfare or injurious to property or improvements in the neighborhood.

b. That the approval of this cellular telecommunication addition is necessary for the public health, safety, convenience or welfare of the community.

The use is for personal telecommunication services. The FCC has established the desirability and need for mobile and wireless telephone service to facilitate communication between mobile units and the existing wire-dependent telephone system. The wireless network supported by these antenna facilities provides greater mobility and accessibility than

the landline networks can offer. The system is considered necessary for public health, safety, convenience and welfare.

B. **ENVIRONMENTAL REVIEW**

The proposed telecommunications facility is categorically exempt from the California Environmental Quality Act (CEQA) under provisions of §15301, Class 1 of the California Environmental Quality Act for the continued operation of existing public or private facilities involving no physical changes or expansion in use.

C. <u>REVIEWING AGENCIES</u>

- 1. Building Inspection Section
- 2. Department of Public Works

ATTACHMENTS

- A. Recommend Findings and Conditions of Approval
- B. Location Map
- C. Survey
- D. Site Plan
- E. Radio Frequency Analysis
- F. PLN 2004-00106, conditions from the 2012 Use Permit Approval

County of San Mateo Planning and Building Department

RECOMMENDED FINDINGS AND CONDITIONS OF APPROVAL

Permit or Project File Number: PLN 2004-00106 Hearing Date: April 20, 2023

Prepared By: Tiare Peña, Project Planner For Adoption By: Zoning Hearing Officer

RECOMMENDED FINDINGS

For the Environmental Review, Find:

1. That the project is categorically exempt from the California Environmental Quality Act (CEQA) under provisions of §15301, Class 1, for the continued operation of existing public or private facilities involving no additional physical changes and no expansion of use.

For the Use Permit, Find:

- 2. That the establishment, maintenance and/or conducting of the proposed use will not, under the circumstances of this particular case, be detrimental to the public welfare or injurious to property or improvements in said neighborhood because the facility will not introduce any significant visual, noise, odor, or light impacts to the surrounding neighborhood.
- 3. That the approval of this use permit renewal for an existing cellular telecommunication facility that is necessary for the public health, safety, convenience or welfare of the community as the site provides telecommunications coverage to the surrounding community, which serves as a benefit to both private and public users.

CONDITIONS OF APPROVAL

1. This approval applies only to the proposal, documents, and plans described in this report and submitted to and approved by the Zoning Hearing Officer on September 6, 2022. Modifications beyond that which was approved by the Zoning Hearing Officer will be subject to review and approval by the Community Development Director and may require review at a public hearing. Minor modifications that are largely consistent with this approval may be approved at the discretion of the Community Development Director.

- 2. This permit shall be valid for ten (10) years from the date of this approval and shall expire on April 20, 2033. If continuation of this use is desired, the applicant shall file a use permit renewal application with the Planning and Building Department six months prior to its expiration and pay the fees applicable at that time.
- 3. This use permit renewal shall be for the continued operation of the existing telecommunication facility only. Any substantial change or change in intensity of use shall require an amendment to the use permit, which requires an application for amendment, payment of applicable fees, and consideration at a public hearing.
- 4. The applicant shall continue to maintain the color of all existing facilities in a manner that is consistent with the color samples on file (ight gray and green). Over time paint colors fade and, as result, facilities may become more visually prominent than initially proposed. The applicant shall continue to take all necessary measures to ensure that the site remains consistent with all approved colors.
- 5. This installation shall be removed in its entirety at that time when this technology becomes obsolete, when the facility is no longer needed to achieve coverage objectives, or if the facility remains inactive for six consecutive months. If any of these circumstances occur, the entire facility, including all antennas and associated equipment, cables, power supplies, etc., shall be removed and the site shall be returned to its pre-construction state to the extent practicable.
- 6. The applicant shall keep their FCC license active and in good standing throughout this permit's 10-year term. The applicant shall immediately notify the Planning and Building Department if any changes to their license occur.



COUNTY OF SAN MATEO - PLANNING AND BUILDING DEPARTMENT

ATTACHMENT B

THIS MAP IS NOT TO BE USED FOR NAVIGATION

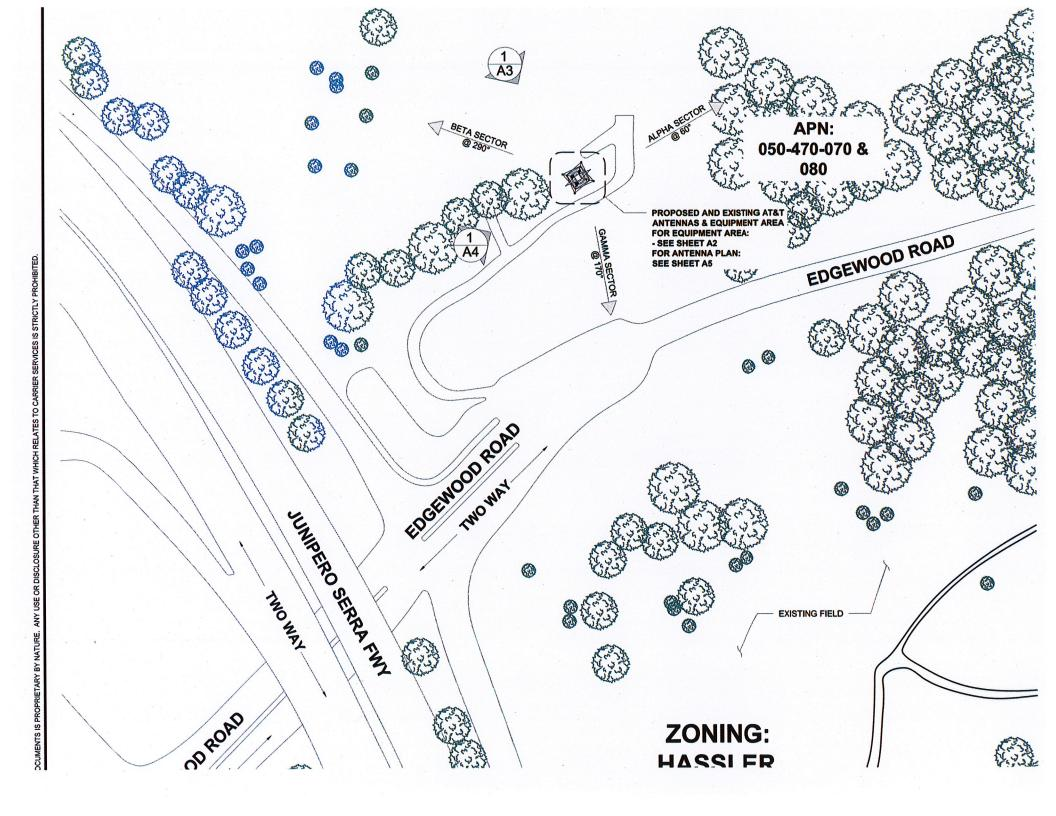
WGS_1984_Web_Mercator_Auxiliary_Sphere

© Latitude Geographics Group Ltd.



COUNTY OF SAN MATEO - PLANNING AND BUILDING DEPARTMENT

ATTACHMENT C





COUNTY OF SAN MATEO - PLANNING AND BUILDING DEPARTMENT

ATTACHMENT D



PROJECT:

PACE#:

LTE 3C & 4TXRX ANTENNA RETROFIT

SITE #: CNU5388

FA #: 10095817 **PTN#:**

3701843799, 3701A0EZQZ 3701A0P71T

3701A0P71P

SAP TOWER #:

MRSFR026119, MRSFR046717 MRSFR060 40812553 MRSFR060928 MRSFR060611

LINE NAME:

JEFFERSON-HILLSDALE JCT 60 KV

TOWER NUMBER: 001/007

SITE NAME:

EDGEWOOD - I-280

SCOPE OF WORK

ADDRESS:

3001 EDGEWOOD ROAD

SAN CARLOS, CA 94070

PROJECT INFORMATION

SITE NAME: COUNTY: ADDRESS:

EDGEWOOD - I-280 SAN MATEO

3001 EDGEWOOD ROAD SAN CARLOS, CA 94070 SAN MATEO COUNTY

JURISDICTION: SITE NUMBER: FA NUMBER: PTN:

10095817 3701843799, 3701A0EZQZ MRSFR026119, MRSFR046717

PACE: USID: 13304 SAP TOWER # 40812553

LINE NAME: JEFFERSON-HILLSDALE JCT 60 KV TOWER #

CNU5388

001/007

APN:

050-470-070 & 080 ZONING CLASSIFICATION: HASSLER OPEN SPACE PRESERVE

OCCUPANCY: CONSTRUCTION TYPE: 11B

37.4703089° N (NAD 83) LATITUDE: LONGITUDE:

122,2911319° W (NAD 83)

PROPERTY OWNER:

MIDPENINSULA REGIONAL OPEN SPACE

330 CASTEL CIRCLE LOS ALTOS, CA 94022

APPLICANT:

AT&T MOBILITY

5001 EXECUTIVE PARKWAY SAN RAMON, CA 94583 CONTACT: BRANDY VASSALLO EMAIL: BV232V@ATT.COM

AT&T PROJECT MANAGER:

BRANDY VASSALLO EMAIL: BV232V@ATT.COM

AT&T CONSTRUCTION

DAVE THOMAS

MANAGER:

EMAIL: DT506U@ATT.COM

AT&T PROPOSES TO:

- REMOVE (3) EXISTING AT&T PANEL ANTENNAS IN POSITION 2 (TYP. OF 3 SECTORS)
- REMOVE (3) EXISTING AT&T RRUS-12 IN POSITION 2 (TYP. OF 3 SECTORS)
- REMOVE (3) EXISTING AT&T RRUW IN EQUIPMENT ENCLOSURE FOR POSITION 1
- REMOVE (9) EXISTING AT&T TMA'S IN POSITION 1 (TYP. OF 3 SECTORS)
- REMOVE (12) EXISTING AT&T 7/8" COAX CABLES
- INSTALL (3) PROPOSED AT&T LTE700/LTEPCS(4X4) PANEL ANTENNAS IN POSITION (2) (TYP. OF 3 SECTORS)
- INSTALL (3) PROPOSED AT&T RRUS4415 B25 IN POSITION 2 (TYP. OF 3 SECTORS)
- INSTALL (3) PROPOSED AT&T RRUS4426 B66 IN POSITION 1 (TYP. OF 3 SECTORS) INSTALL (3) PROPOSED AT&T SWIVEL MOUNTS FOR RRU'S (TYP.OF 3 SECTORS)
- INSTALL (1) PROPOSED AT&T DC-6 RAYCAP (SQUID)
- INSTALL (1) PROPOSED AT&T 2" FLEXIBLE CONDUIT
- INSTALL (1) PROPOSED AT&T 5216 UNIT INSIDE PURCELL CABINET
- INSTALL (1) PROPOSED AT&T XMU UNIT INSIDE PURCELL CABINET
- INSTAL PROPOSED AT&T DC-12 RAYCAP INSIDE EXISTING EQUIPMENT ENCLOSURE
- INSTALL (1) PROPOSED AT&T POWER PLANT INSIDE EXISTING EQUIPMENT ENCLOSURE

VICINITY MAP LOCAL MAP Edgewood Caltrans Park & Ride Caltrans Park & Ride NOT TO SCALE NORTH NOT TO SCALE NORTH DRIVING DIRECTIONS REFERENCE MATERIALS

PROJECT CONSULTANTS

PROJECT MANAGEMENT: SAC WIRELESS, LLC

1401 WILLOW PASS ROAD, SUITE 350

DIRECTIONS FROM: OAKI AND INTERNATIONAL AIRPORT

CONTRACTOR TO USE VERSION OF THE

CUI AU' OF COI

- 1. THE FOLLOWING INFORMATION IS A GUIDELINE WITH RESPECT TO PREVAILING STANDARDS LIMITING HUMAN EXPOSURE TO RADIO FREQUENCY ENERGY AND SHOULD BE USED AS SUCH. IF THE SITE'S EMF REPORT OR ANY LOCAL, STATE OR FEDERAL GUIDELINES OR REGULATION SHOULD BE IN CONFLICT WITH ANY PART OF THESE NOTES OR PLANS, THE MORE RESTRICTIVE GUIDELINE OR REGULATION SHALL BE FOLLOWED AND OVERRIDE THE LESSER.
- 2. THE PUBLIC LIMIT OF RF EXPOSURE ALLOWED BY AT&T IS 1MWCM² AND THE OCCUPATIONAL LIMIT OF RF EXPOSURE ALLOWED BY AT&T IS 5MWCM²
- 3. IF THE BOTTOM OF THE ANTENNA IS MOUNTED (8) EIGHT FEET ABOVE THE GROUND OR ROOF LINE OF THE PERSONAL COMMUNICATION SYSTEM (PCS) AND DOES NOT EXCEED THE PUBLIC LIMIT OF RF EXPOSURE LIMIT THEN NO STRIPING OR BARRICADES SHOULD BE NEEDED.
- 4. IF THE PUBLIC LIMIT OF RF EXPOSURE ON THE SITE IS EXCEEDED AND THE AREA IS PUBLICLY ACCESSIBLE (E.G. ROOF ACCESS DOOR CANNOT BE LOCKED OR THERE IS AN EXISTING FIRE EGRESS), THEN BOTH BARRICADES AND STRIPING WILL BE NEEDED AROUND THE ANTENNAS. THE EXACT EXTENT OF THE BARRICADES AND STRIPING WILL BE DETERMINED BY THE EMF REPORT FOR THE SITE DONE BEFORE OR SHORTLY AFTER THE CONSTRUCTION OF THE SITE. USE THE PLANS AS A GUIDELINE FOR PLACEMENT OF SUCH BARRICADES AND STRIPING
- 5. IF THE PUBLIC LIMIT OF RF EXPOSURE ON THE SITE IS NOT EXCEEDED AND THE AREA IS NOT PUBLICLY ACCESSIBLE (E.G. ROOF ACCESS DOOR IS LOCKED), THEN JUST STRIPING OUT TO THE PUBLIC LIMIT WILL BE NEEDED AROUND THE ANTENNAS. THE EXACT EXTENT OF THE STRIPING WILL BE DETERMINED BY THE EMF REPORT FOR THE SITE DONE BEFORE OR SHORTLY AFTER THE CONSTRUCTION OF THE SITE. USE THE PLANS AS A GUIDELINE FOR PLACEMENT OF SUCH STRIPING.
- 6. ALL TRANSMIT ANTENNAS REQUIRE A (3) THREE LANGUAGE WARNING SIGN WRITTEN IN ENGLISH, SPANISH, AND CHINESE. THIS SIGN WILL BE PROVIDED TO THE CONTRACTOR BY THE AT&T CONSTRUCTION MANAGER AT THE TIME OF CONSTRUCTION. THE LARGER SIGN SHALL BE PLACED AT ALL ROOF ACCESS LOCATIONS AND ON ALL BARRICADES IN PLAIN SIGHT AND THE SMALLER SIGN SHALL BE PLACED ON THE ANTENNAS THEMSELVES OR ON THE OUTSIDE OF THE ANTENNA ENCLOSURES IN A MANNER THAT IS EASILY SEEN BY ANY PERSON ON THE ROOF. WARNING SIGNS SHALL COMPLY WITH ANSI C95.2 COLOR, SYMBOL, AND CONTENT CONVENTIONS. ALL SIGNS WILL HAVE AT&T'S NAME AND THE COMPANY CONTACT INFORMATION (E.G. TELEPHONE NUMBER) TO ARRANGE FOR ACCESS TO THE RESTRICTED AREAS. THIS TELEPHONE NUMBER WILL BE PROVIDED TO THE CONTRACTOR BY THE AT&T CONSTRUCTION PROJECT MANAGER AT THE TIME OF CONSTRUCTION.
- 7. PHOTOS OF ALL STRIPING, BARRICADES, AND SIGNAGE WILL BE PART OF THE CONTRACTORS CLOSE OUT PACKAGE AND WILL BE TURNED INTO THE AT&T CONSTRUCTION PROJECT MANAGER AT THE END OF CONSTRUCTION. STRIPING SHALL BE DONE WITH FADE RESISTANT YELLOW SAFETY PAINT IN A CROSS HATCH PATTERN. ALL BARRICADES SHALL BE MADE OF AN RF FRIENDLY MATERIAL SO THAT THEY DO NOT BLOCK OR INTERFERE WITH THE OPERATION OF THE SITE AND SHALL BE PAINTED WITH FADE RESISTANT YELLOW SAFETY PAINT. THE CONTRACTOR SHALL PROVIDE ALL RF FRIENDLY BARRICADES NEEDED AND SHALL PROVIDE THE AT&T CONSTRUCTION PROJECT MANAGER WITH A DETAILED SHOP DRAWING OF EACH BARRICADE.
- 8. ALL REQUIRED SIGNAGE WILL BE INSTALLED AS NEEDED AND FIELD VERIFIED.
- 9. NOTE: OWNER HAS REQUESTED A BARRIER TO BE PLACED AT THE LIMIT OF RE EXPOSURE IN LIEU OF THE STRIPING. PLEASE SEE PLANS & DETAILS ON SHEET A-8. NO STRIPING WILL BE REQUIRED



NOTICE TO WORKERS

RADIO FREQUENCY ANTENNAS ON THIS ROOF PLEASE EXERCISE CAUTION AROUND ANTENNAS AND OBEY POSTED SIGNS AND/OR MARKINGS. FOR ACCESS TO RESTRICTED AREAS OR FOR FURTHER INFORMATION, PLEASE CALL 1-800-832-6662 (SITE NUMBER: CNU5388)

IN ACCORDANCE WITH FCC RULES 47 CFR 1.1310

AVISO A TRABAJADORES

EN ESTE TECHO HAY ANTENAS DE RADIOFRECUENCIA. POR FAVOR USE PRECAUCIÓN ALREDEDOR DE LAS ANTENAS Y OBEDEZCA LOS AVISOS Y/O MARCAS PUESTOS. PARA OBTENER ACCESO A LAS ZONAS RESTRINGIDAS O PARA OBTENER MÁS INFORMACIÓN, LLAME AL TELÉFONO 1-800-832-6662 (NUMERO DE SITIO: CNU5388)

DE ACUERDO A LAS REGLAS DE FCC 47 CFR 1.1310

工作人員注意

此屋宇房頂有射頻天線裝置 在天線範圍四周務請小心,並遵照各己張貼之指示 及/或標繳行事 如需進入禁區範圍或索取更多資料 請致電1-800-832-6662 此站區號: CNU5388



- FOR THE PURPOSE OF CONSTRUCTION DRAWINGS, THE FOLLOWING DEFINITIONS SHALL APPLY: CONTRACTOR/CM - SAC WIRELESS SUB-CONTRACTOR - PER TRADE OWNER - AT&T
- ALL SITE WORK SHALL BE COMPLETED AS INDICATED ON THE DRAWINGS AND AT&T PROJECT SPECIFICATIONS.
- 3. GENERAL CONTRACTOR SHALL VISIT THE SITE AND SHALL FAMILIARIZE HIMSELF WITH ALL CONDITIONS AFFECTING THE PROPOSED WORK AND SHALL MAKE PROVISIONS. GENERAL CONTRACTOR SHALL BE RESPONSIBLE FOR FAMILIARIZING HIMSELF WITH ALL CONTRACT DOCUMENTS, FIELD CONDITIONS, DIMENSIONS, AND CONFIRMING THAT THE WORK MAY BE ACCOMPLISHED AS SHOWN PRIOR TO PROCEEDING WITH CONSTRUCTION. ANY DISCREPANCIES SHALL BE BROUGHT TO THE ATTENTION OF THE ENGINEER PRIOR TO THE COMMENCEMENT OF WORK.
- I. ALL MATERIALS FURNISHED AND INSTALLED SHALL BE IN STRICT ACCORDANCE WITH ALL APPLICABLE CODES, REGULATIONS, AND ORDINANCES, GENERAL CONTRACTOR SHALL ISSUE ALL APPROPRIATE NOTICES AND COMPLY WITH ALL LAWS, ORDINANCES, RULES, REGULATIONS, AND LAWFUL ORDERS OF ANY PUBLIC AUTHORITY REGARDING THE PERFORMANCE OF WORK.
- 5. ALL WORK CARRIED OUT SHALL COMPLY WITH ALL APPLICABLE MUNICIPAL AND UTILITY COMPANY SPECIFICATIONS AND LOCAL JURISDICTIONAL CODES, ORDINANCES, AND APPLICABLE REGULATIONS.
- UNLESS NOTED OTHERWISE, THE WORK SHALL INCLUDE FURNISHING MATERIALS, EQUIPMENT, APPURTENANCES, AND LABOR NECESSARY TO COMPLETE ALL INSTALLATIONS AS INDICATED ON THE DRAWNIGS
- 7. PLANS ARE NOT TO BE SCALED, THESE PLANS ARE INTENDED TO BE A DIAGRAMMATIC OUTLINE ONLY UNLESS OTHERWISE NOTED. DIMENSIONS SHOWN ARE TO FINISH SURFACES UNLESS OTHERWISE NOTED. SPACING BETWEEN EQUIPMENT IS THE MINIMUM REQUIRED CLEARANCE. THEREFORE, IT IS CRITICAL TO FIELD VERIFY DIMENSIONS, SHOULD THERE BE ANY QUESTIONS REGARDING THE CONTRACT DOCUMENTS, THE CONTRACT OR SHALL BE RESPONSIBLE FOR OBTAINING A CLARIFICATION FROM THE ENGINEER PRIOR TO PROCEEDING WITH THE WORK. DETAILS ARE INTENDED TO SHOW DESIGN INTENT. MODIFICATIONS MAY BE REQUIRED TO SUIT JOB DIMENSIONS OR CONDITIONS AND SUCH MODIFICATIONS SHALL BE INCLUDED AS PART OF WORK AND PREPARED BY THE ENGINEER PRIOR TO PROCEEDING WITH WORK.
- B. THE CONTRACTOR SHALL INSTALL ALL EQUIPMENT AND MATERIALS IN ACCORDANCE WITH MANUFACTURER'S RECOMMENDATIONS UNLESS SPECIFICALLY STATED OTHERWISE.
- IF THE SPECIFIED EQUIPMENT CANNOT BE INSTALLED AS SHOWN ON THESE DRAWINGS, THE CONTRACTOR SHALL PROPOSE AN ALTERNATIVE INSTALLATION SPACE FOR APPROVAL BY THE ENGINEER PRIOR TO PROCEEDING.
- 10. GENERAL CONTRACTOR SHALL BE RESPONSIBLE FOR THE SAFETY OF WORK AREA, ADJACENT AREAS AND BUILDING OCCUPANTS THAT ARE LIKELY TO BE AFFECTED BY THE WORK UNDER THIS CONTRACT. WORK SHALL CONFIRM TO ALL OSHA REQUIREMENTS AND THE LOCAL JURISDICTION.
- 11. GENERAL CONTRACTOR SHALL COORDINATE WORK AND SCHEDULE WORK ACTIVITIES WITH OTHER DISCIPLINES.
- 12. ERECTION SHALL BE DONE IN A WORKMANLIKE MANNER BY COMPETENT EXPERIENCED WORKMAN IN ACCORDANCE WITH APPLICABLE CODES AND THE BEST ACCEPTED PRACTICE. ALL MEMBERS SHALL BE LAID PLUMB AND TRUE AS INDICATED ON THE DRAWINGS.
- SEAL PENETRATIONS THROUGH FIRE RATED AREAS WITH UL LISTED MATERIALS APPROVED BY LOCAL JURISDICTION. CONTRACTOR SHALL KEEP AREA CLEAN, HAZARD FREE, AND DISPOSE OF ALL DEBRIS.
- 14. WORK PREVIOUSLY COMPLETED IS REPRESENTED BY LIGHT SHADED LINES AND NOTES. THE SCOPE OF WORK FOR THIS PROJECT IS REPRESENTED BY DARK SHADED LINES AND NOTES. CONTRACTOR SHALL NOTIFY THE GENERAL CONTRACTOR OF ANY EXISTING CONDITIONS THAT DEVIATE FROM THE DRAWINGS PRIOR TO BEGINNING CONSTRUCTION.
- CONTRACTOR SHALL PROVIDE WRITTEN NOTICE TO THE CONSTRUCTION MANAGER 48 HOURS PRIOR TO COMMENCEMENT OF WORK
- 16. THE CONTRACTOR SHALL PROTECT EXISTING IMPROVEMENTS, PAVEMENTS, CURBS, LANDSCAPING AND STRUCTURES. ANY DAMAGED PART SHALL BE REPAIRED AT CONTRACTOR'S EXPENSE TO THE SATISFACTION OF THE OWNER.
- THE CONTRACTOR SHALL CONTACT UTILITY LOCATING SERVICES PRIOR TO THE START OF CONSTRUCTION.
- 18. GENERAL CONTRACTOR SHALL COORDINATE AND MAINTAIN ACCESS FOR ALL TRADES AND CONTRACTORS TO THE SITE AND/OR BUILDING.
- THE GENERAL CONTRACTOR SHALL BE RESPONSIBLE FOR SECURITY OF THE SITE FOR THE DURATION OF CONSTRUCTION UNTIL JOB COMPLETION.
- THE GENERAL CONTRACTOR SHALL MAINTAIN IN GOOD CONDITION ONE COMPLETE SET OF PLANS WITH ALL REVISIONS, ADDENDA, AND CHANGE ORDERS ON THE PREMISES AT ALL TIMES.
- 21. THE GENERAL CONTRACTOR SHALL PROVIDE PORTABLE FIRE EXTINGUISHERS WITH A RATING OF NOT LESS THAN 2-A OT 2-A:10-B:C AND SHALL BE WITHIN 25 FEET OF TRAVEL DISTANCE TO ALL PORTIONS OF WHERE THE WORK IS BEING COMPLETED DURING CONSTRUCTION.
- 2. ALL EXISTING ACTIVE SEWER, WATER, GAS, ELECTRIC, AND OTHER UTILITIES SHALL BE PROTECTED AT ALL TIMES, AND WHERE REQUIRED FOR THE PROPER EXECUTION OF THE WORK, SHALL BE RELOCATED AS DIRECTED BY THE ENGINEER, EXTREME CAUTION SHOULD BE USED BY THE CONTRACTOR WHEN EXCAVATING OR DRILLING PIERS AROUND OR NEAR UTILITIES. CONTRACTOR SHALL PROVIDE SAFETY TRAINING FOR THE WORKING CREW. THIS SHALL INCLUDE BUT NOT BE LIMITED TO A) FALL PROTECTION, B) CONFIDED SPACE OF SHERICAL SAFETY AND D) TRENCHING & EXCAVATION

- 33. NO OUTDOOR STORAGE OR SOLID WASTE CONTAINERS ARE PROPOSED.
- 34. ALL MATERIAL SHALL BE FURNISHED AND WORK SHALL BE PERFORMED IN ACCORDANCE WITH THE LATEST REVISION AT&T MOBILITY GROUNDING STANDARD "TECHNICAL SPECIFICATION FOR CONSTRUCTION OF GSMIGPRS WIRELESS SITES" AND "TECHNICAL SPECIFICATION FOR FACILITY GROUNDING". IN CASE OF A CONFLICT BETWEEN THE CONSTRUCTION SPECIFICATION AND THE DRAWINGS, THE DRAWINGS SHALL GOVERN.
- 35. CONTRACTORS SHALL BE RESPONSIBLE FOR OBTAINING ALL PERMITS AND INSPECTIONS REQUIRED FOR CONSTRUCTION. IF CONTRACTOR CANNOT OBTAIN A PERMIT, THEY MUST NOTIFY THE GENERAL CONTRACTOR IMMEDIATELY.
- 36. CONTRACTOR SHALL REMOVE ALL TRASH AND DEBRIS FROM THE SITE ON A DAILY BASIS.
- 37. INFORMATION SHOWN ON THESE DRAWINGS WAS OBTAINED FROM SITE VISITS AND/OR DRAWINGS PROVIDED BY THE SITE OWNER. CONTRACTORS SHALL NOTIFY THE ENGINEER OF ANY DISCREPANCIES PRIOR TO ORDERING MATERIAL OR PROCEEDING WITH CONSTRUCTION.
- 38. NO WHITE STROBE LIGHTS ARE PERMITTED. LIGHTING IF REQUIRED, WILL MEET FAA STANDARDS AND REQUIREMENTS.

ANTENNA MOUNTING

- DESIGN AND CONSTRUCTION OF ANTENNA SUPPORTS SHALL CONFORM TO CURRENT ANSI/TIA-222 OR APPLICABLE LOCAL CODES.
- 40. ALL STEEL MATERIALS SHALL BE GALVANIZED AFTER FABRICATION IN ACCORDANCE WITH ASTM A123 "ZINC (HOT-DIP GALVANIZED) COATINGS ON IRON AND STEEL PRODUCTS", UNLESS NOTED OTHERWISE.
- ALL BOLTS, ANCHORS AND MISCELLANEOUS HARDWARE SHALL BE GALVANIZED IN ACCORDANCE WITH ASTM A153 "ZINC-COATING (HOT-DIP) ON IRON AND STEEL HARDWARE", UNLESS NOTED OTHERWISE.
- 42. DAMAGED GALVANIZED SURFACES SHALL BE REPAIRED BY COLD GALVANIZING IN ACCORDANCE WITH ASTM A780.
- 43. ALL ANTENNA MOUNTS SHALL BE INSTALLED WITH LOCK NUTS, DOUBLE NUTS AND SHALL BE TORQUED TO MANUFACTURER'S RECOMMENDATIONS.
- 44. CONTRACTOR SHALL INSTALL ANTENNA PER MANUFACTURER'S RECOMMENDATION FOR INSTALLATION AND GROUNDING.
- 45. ALL UNUSED PORTS ON ANY ANTENNAS SHALL BE TERMINATED WITH A 50-OHM LOAD TO ENSURE ANTENNAS PERFORM AS DESIGNED.
- 16. PRIOR TO SETTING ANTENNA AZIMUTHS AND DOWNTILTS, ANTENNA CONTRACTOR SHALL CHECK THE ANTENNA MOUNT FOR TIGHTNESS AND ENSURE THAT THEY ARE PLUMB. ANTENNA AZIMUTHS SHALL BE SET FROM TRUE NORTH AND BE ORIENTED WITHIN +/- 5% AS DEFINED BY THE RFDS. ANTENNA DOWNTILTS SHALL BE WITHIN +/- 0.5% AS DEFINED BY THE RFDS. REFER TO ND-00246.
- 47. JUMPERS FROM THE TMA'S MUST TERMINATE TO OPPOSITE POLARIZATION'S IN EACH SECTOR.
- 48. CONTRACTOR SHALL RECORD THE SERIAL #, SECTOR, AND POSITION OF EACH ACTUATOR INSTALLED AT THE ANTENNAS AND PROVIDE THE INFORMATION TO AT&T.
- 49. TMA'S SHALL BE MOUNTED ON PIPE DIRECTLY BEHIND ANTENNAS AS CLOSE TO ANTENNA AS FEASIBLE IN A VERTICAL POSITION.

TORQUE REQUIREMENTS

- 50. ALL RF CONNECTIONS SHALL BE TIGHTENED BY A TORQUE WRENCH.
- 51. ALL RF CONNECTIONS, GROUNDING HARDWARE AND ANTENNA HARDWARE SHALL HAVE A TORQUE MARK INSTALLED IN A CONTINUOUS STRAIGHT LINE FROM BOTH SIDES OF THE CONNECTION.

 A. RF CONNECTION BOTH SIDES OF THE CONNECTOR.

 B. GROUNDING AND ANTENNA HARDWARE ON THE NUT SIDE STARTING FROM THE THREADS TO THE SOLID SURFACE. EXAMPLE OF SOLID SURFACE: GROUND BAR, ANTENNA BRACKET METAL.

FIBER & POWER CABLE MOUNTING

- 33. THE FIBER OPTIC TRUNK CABLES SHALL BE INSTALLED INTO CONDUITS, CHANNEL CABLE TRAYS, OR CABLE TRAY, WHEN INSTALLING FIBER OPTIC TRUNK CABLES INTO A CABLE TRAY SYSTEM, THEY SHALL BE INSTALLED INTO AN INTER DUCT AND A PARTITION BARRIER SHALL BE INSTALLED BETWEEN THE 600 VOLT CABLES AND THE INTER DUCT IN ORDER TO SEGREGATE CABLE TYPES. OPTIC FIBER TRUNK CABLES SHALL HAVE APPROVED CABLE RESTRAINTS EVERY (60) SIXTY FEET AND SECURELY FASTENED TO THE CABLE TRAY SYSTEM. NFPA 70 (NEC) ARTICLE 770 RULES SHALL APPLY.
- 54. THE TYPE TC-ER CABLES SHALL BE INSTALLED INTO CONDUITS, CHANNEL CABLE TRAYS, OR CABLE TRAY AND SHALL BE SECURED AT INTERVALS NOT EXCEEDING (6) SIX FEET. AN EXCEPTION; WHERE TYPE TC-ER CABLES ARE NOT SUBJECT TO PHYSICAL DAMAGE, CABLES SHALL BE PERMITTED TO MAKE A TRANSITION BETWEEN CONDUITS, CHANNEL CABLE TRAYS, OR CABLE TRAY WHICH ARE SERVING UTILIZATION EQUIPMENT OR DEVICES, A DISTANCE (6) SIX FEET SHALL NOT BE EXCEEDED WITHOUT CONTINUOUS SUPPORTING. NFPA 70 (NEC) ARTICLES 336 AND 392 RULES SHALL APPLY.
- WHEN INSTALLING OPTIC FIBER TRUNK CABLES OR TYPE TC-ER CABLES INTO CONDUITS, NFPA 70 (NEC) ARTICLE 300 RULES SHALL APPLY.
- 56 61. RESERVED FOR ADDITIONAL NOTES.

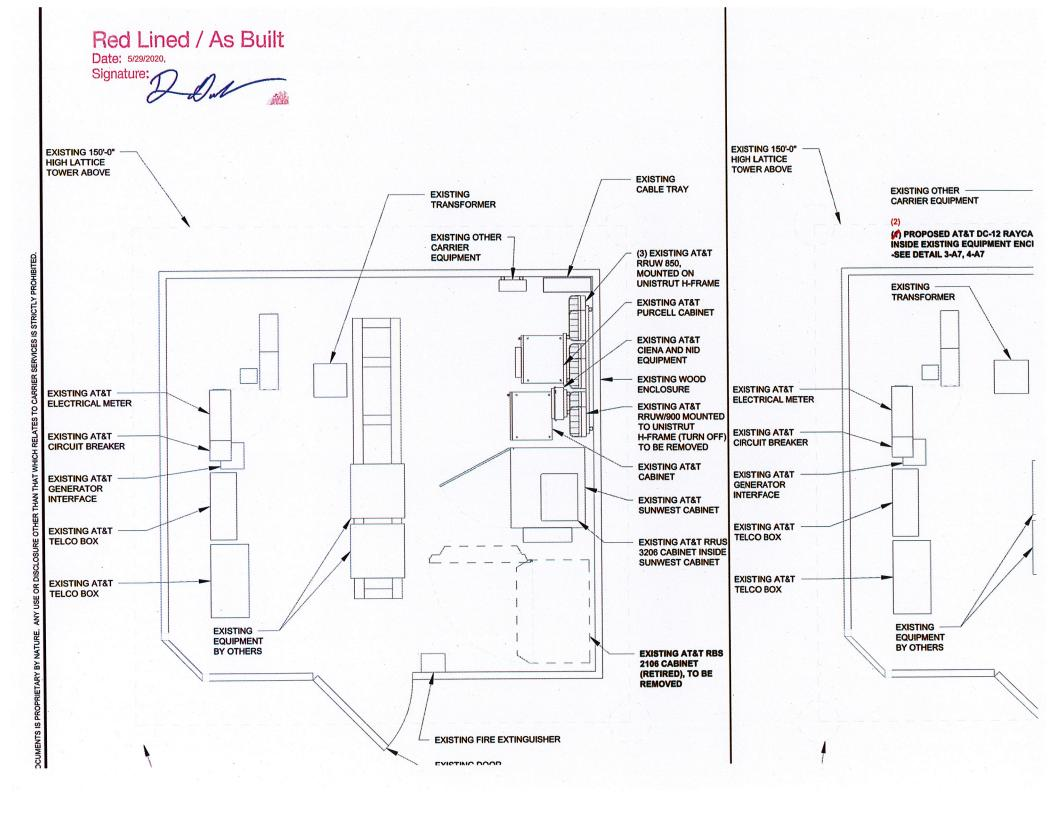
COAXIAL CABLE NOTES

62. TYPES AND SIZES OF THE ANTENNA CABLE ARE BASED ON ESTIMATED LENGTHS. PRIOR TO

- 69. CONTRACTOR SHAL CABLES, AND RET C FOR THE PURPOSE. AND RECOMMENDA
- 0. CONTRACTOR TO V HANGERS ARE NOT WITH NEW SNAP IN

GENERAL CABLE AND EC

- 71. CONTRACTOR SHALL CONFIGURATION, MA
- 72. ALL CONNECTIONS F MANUFACTURER'S RI
- 73. CONTRACTOR SHALL DIRECTIONS ON CABI
- 74. ALL OUTDOOR RF CC CONNECTORS, USING SHALL HAVE A MINIMI WRAPPED THREE TIN NOT ALLOWED.
- 75. IF REQUIRED TO PAIL
 - B. PAINT COLO
 - D. DO NOT PAIN
- 76. ALL CABLES SHALL E RECOMMENDATIONS A. GROUNDING AT TH B. GROUNDING AT N REQUIRED.
- C. GROUNDING AT BAD. GROUNDING OUTS E. GROUNDING INSID
- 77. ALL PROPOSED GRO BAR DOWNLEADS A N OR COMPRESSION.



GENERAL CONTRACTOR SHALL MAKE SURE SAFETY CLIMB IS 100% FREE OF COAX AND

MOUNTS AFTER INSTALL IS COMPLETE.

Red Lined / As Built

Signature:

OCUMENTS IS PROPRIETARY BY NATURE. ANY USE OR DISCLOSURE OTHER THAN THAT WHICH RELATES TO

NOTE:

GENERAL CONTRACTOR SHALL MAKE SURE SAFETY CLIMB IS 100% FREE OF COAX AND MOUNTS AFTER INSTALL IS COMPLETE.

(3) PROPOSED AT&T SWIVEL MOUNTS FOR RRU'S, (1) PER SECTORS (TYP. OF 3 SECTORS)
-SEE DETAIL 6/A7

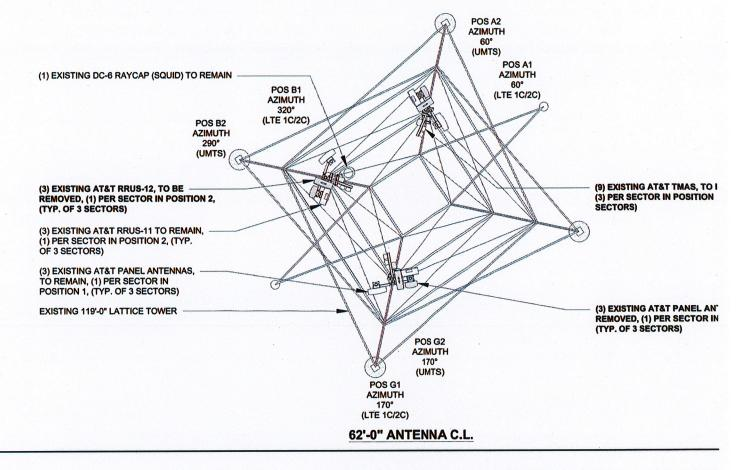
(3) EXISTING AT&T RRUS-4415 B25, (1) PER SECTOR IN POSITION 2, (TYP. OF 3 SECTORS) -SEE DETAIL 3/A6, 6/A6

(3) EXISTING AT&T RRUS-11, (1) PER SECTOR IN POSITION 2, (TYP. OF 3 SECTORS)

EXISTING 119'-0" LATTICE TOWER

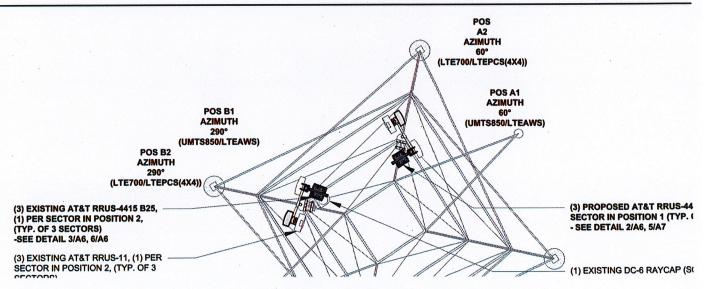
Date: 5/29/2020, Signature:

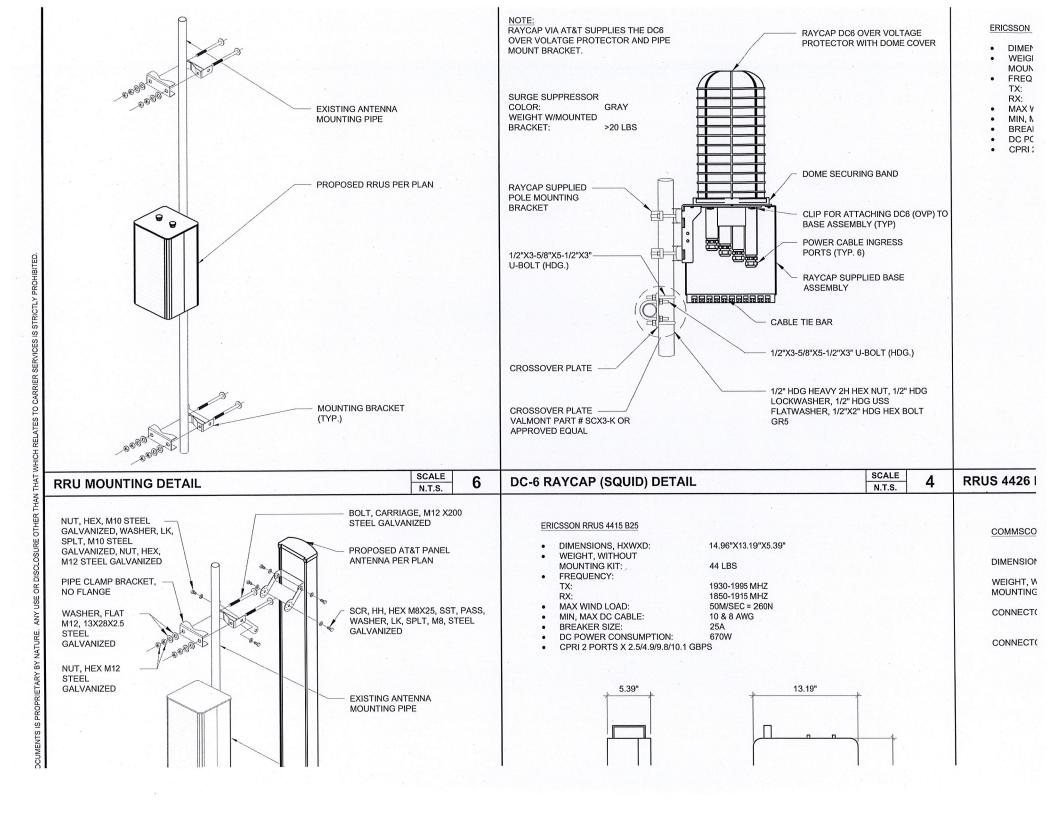
DON

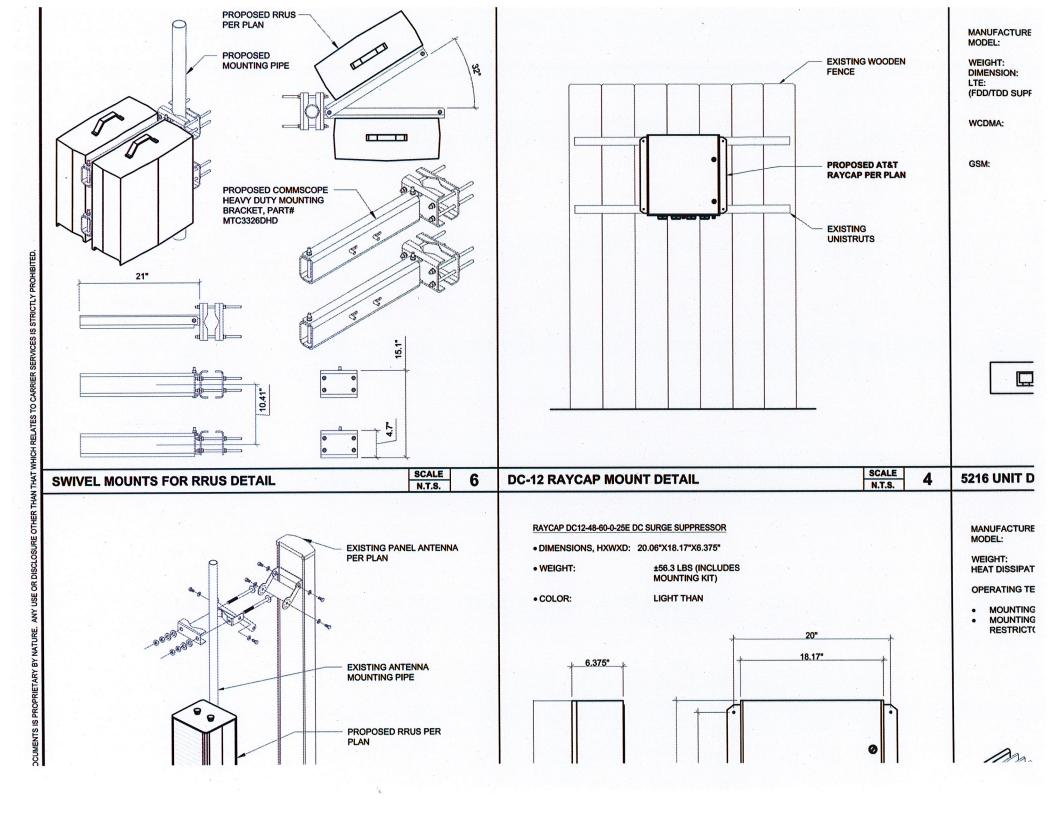


EXISTING ANTENNA PLAN

OCUMENTS IS PROPRIETARY BY NATURE.





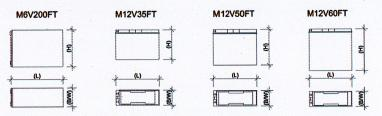


Red Lined / As Built

Date: 5/29/2020, Signature:

TECHNICAL CHARACTERISTICS AND DATA

TYPE	PART NUMBER	NOM. VOLTAGE V	LEGTH (L) IN.	(B/W)	HEIGHT (H) MAX. IN.	WEIGHT APPROX. LBS
M6V200FT	NAMT060200HM0FA	6	14.21"	5.19"	9.84"	74.96
M12V35FT	NAMF120035HM0MA	12	11.02"	4.21"	7.44"	30.86
M12V50FT	NAMF120050HM0MA	12	11.02"	4.21"	9.09"	39.68
M12V60FT	NAMF120060HM0MA	12	11.02"	4.21"	10.35"	50.70
M12V90FT	NAMF120090HM0FA/ NAMF120090VM0FU	12	15.55"	4.13"	10.63"	68.34
M12V105FT	NAMF120105HM0FA/ NAMF120105VM0FU	12	20.12"	4.33"	9.37"	78.92
M12V125FT	NAMF120125HM0FA	12	22"	4.88"	11.14"	104.94
M12V155FT	NAMF120155HM0FA	12	22"	4.88"	11.14"	116.40
M12V190FT	NAMF120190HM0FA	12	22"	4.88"	12.52"	136.687



PROPOSED PER PLAN

M6V90FT M12V105FT M12V125FT - M12V190FT

(4) 1/2"Ø HIL STAINLESS W 2" MIN. E (SPECIAL IN REQUIRED

SCALE SCALE **ANCHORAG** 5 **BATTERY SPECS & DETAIL NOT USED** N.T.S. N.T.S.

OUTDOOR NETSURE 5212 DC POWER SYSTEM

TECHNICAL SPECIFICATIONS:

DC POWER SYSTEM FEATURES:

- NOMINAL SYSTEM VOLTAGE: -48 VDC OR + 24VDC

MICROPROCESSOR (ACU+)

- CONTRO:

- GROUND BAR:

10 POSITIONS

- TERMINAL BLOCK:

12-PAIR PHOENIX BLOCK

RATED OUTPUT CAPACITY - MAXIMUM CONFIGURATION:

- SYSTEM:

525 AMPS AT -48 VDC PLUS REDUNDANCY 400 AMPS AT +24 VDC PLUS REDUNDANCY

- RECTIFIER:

2000 WATTS (41.7 A)

- CONVERTER:

1200 WATTS (50 A), -48 VDC TO +24 VDC

[MAX CAPACITY (6) -48 V BATTERY STRINGS]

- DISTRIBUTION PANEL (TOP):

WIRED FOR (16) +24 V AND (13) -48 V BULLET POSITION

(BOTTOM):

(30) -48 V BULLET POSITIONS

THERMAL SOLUTIONS:

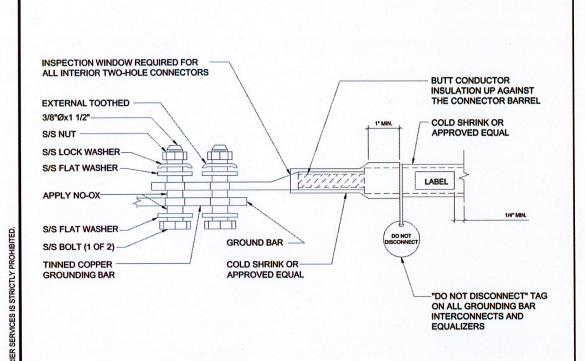
- POWER CHAMBER:

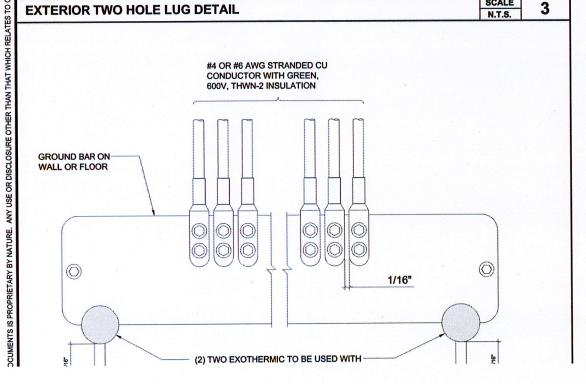
2500 WATT DOOR-MOUNTED HEAT EXCHANGER 2 RU AVAILABLE SPACE FOR SURGE PROTECTION

- BATTERY CHAMBER:

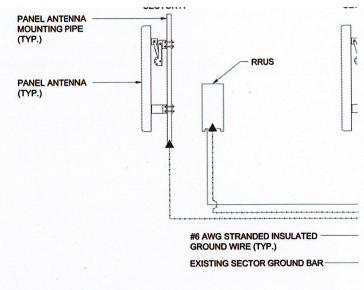
FAN COOLED, FRESH AIR VENTILATION,

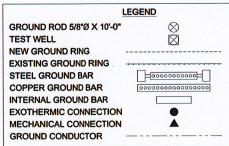
OCUMENTS IS PROPRIETARY BY NATURE.



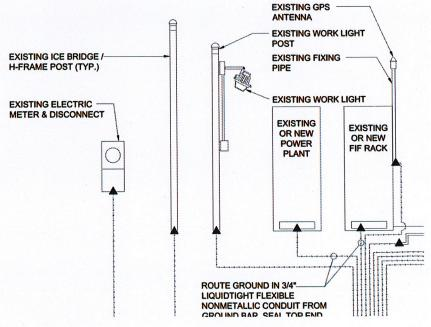


SCALE





Red I Date: 5/29 Signature





COUNTY OF SAN MATEO - PLANNING AND BUILDING DEPARTMENT

ATTACHMENT E



Radio Frequency Emissions Compliance Report For AT&T Mobility

Site Structure Type: 3001 Edgewood Road Edgewood - I-280 Site Name:

Modification Longitude: Latitude:

Project: July 11, 2022 Report Date:

San Carlos, CA 94070

-122.2911319 37.4703089 Monopole

Compliance Statement

proposed operation will not expose members of the General Public to hazardous levels of RF energy at ground Based on information provided by AT&T Mobility and predictive modeling, the Edgewood - I-280 installation proposed by AT&T Mobility will be compliant with Radiofrequency Radiation Exposure Limits of 47 C.F.R. §§ 1.1307(b)(3) and 1.1310. RF alerting signage at the base of the Monopole and restricting access to authorized climbers that have completed RF safety training is required for Occupational environment compliance. The level or in adjacent buildings.

Certification

Exposure Assessment report and believe it to be both I, David C. Cotton, Jr., am the reviewer and approver of this report and am fully aware of and familiar with the Rules and Regulations of both the Federal Occupational Safety and Health Administration (OSHA) with regard to Human Exposure to Radio Frequency I have reviewed this Radio Frequency Radiation, specifically in accordance with FCC's OET and true and accurate to the best of my knowledge. Commissions (FCC) Regulations Communications and Rules

David Charles Cotton, Jr. Registered Professional Engineer (Electrica State of California, 18838 NO. 18838 2022-Jul-11

General Summary

Uncontrolled exposure limits apply to those situations in which persons may not be aware of the presence of over their exposure. Occupational / Controlled exposure limits apply to situations in which persons are exposed as a consequence of their employment, have been made fully aware of the potential for exposure, and can General as a percentage of the frequency-specific limits and added to determine if 100% of the exposure limit has been exceeded. The FCC Rules define two tiers of permissible exposure differentiated by the situation in which the electromagnetic energy, where exposure is not employment-related, or where persons cannot exercise control The compliance framework is derived from the Federal Communications Commission (FCC) Rules and Regulations for preventing human exposure in excess of the applicable Maximum Permissible Exposure ("MPE") limits. At any location at this site, the power density resulting from each transmitter may be expressed exposure takes place and/or the status of the individuals who are subject to exposure. General Population / The FCC the FCC Based on the criteria for these classifications, Population limit is considered to be a level that is safe for continuous exposure time. Population limit is 5 times more restrictive than the Occupational limits. exercise control over their exposure.

In situations where the predicted MPE exceeds the General Population threshold in an accessible area as a result of emissions from multiple transmitters, FCC licensees that contribute greater than 5% of the aggregate MPE share responsibility for mitigation.

Table 1: FCC Limits

	Limits for General Populati	Limits for General Population/ Uncontrolled Exposure	Limits for Occupational/ Controlled Exposure	Controlled Exposure
Frequency (MHz)	Power Density (mW/cm²)	Averaging Time (minutes)	Power Density (mW/cm²)	Averaging Time (minutes)
30-300	0.2	30	-	9
300-1500	1/1500	30	1/300	9
1500-100,000	1.0	30	5.0	9

f=Frequency (MHz)

Based on the computational guidelines set forth in FCC OET Bulletin 65, Waterford Consultants, LLC has developed software to predict the overall Maximum Permissible Exposure possible at any location given the spatial orientation and operating parameters of multiple RF sources. The power density in the Far Field of an RF source is specified by OET-65 Equation 5 as follows:

$$S = \frac{EIRP}{4 \cdot \pi \cdot R^2} \text{ (mW/cm}^2\text{)}$$

the antenna and point of study. Additionally, consideration is given to the manufacturers' horizontal and vertical antenna patterns as well as radiation reflection. At any location, the predicted power density in the Far Field is the spatial average of points within a 0 to 6-foot vertical profile that a person would occupy. Near where EIRP is the Effective Radiated Power relative to an isotropic antenna and R is the distance between field power density is based on OET-65 Equation 20 stated as

$$S = \left(\frac{180}{\theta_{\rm SW}}\right) \cdot \frac{100 \cdot P_{in}}{\pi \cdot R \cdot h} \; (\text{mW/cm}^2)$$

where P_{in} is the power input to the antenna, θ_{BW} is the horizontal pattern beamwidth and h is the aperture length. Some antennas employ beamforming technology where RF energy allocated to each customer device is dynamically directed toward their location. This analysis includes a statistical factor reducing the actual power of the antenna system to 32% of maximum theoretical power to account for spatial distribution of users, network utilization, time division duplexing, and scheduling time. AT&T recommends the use of this factor based on a combination of guidance from its antenna system manufacturers, supporting international industry standards, industry publications, and its extensive experience.

Analysis

AT&T Mobility proposes the following installation at this location:

- REMOVE (3) EXISTING AT&T PANEL ANTENNAS IN POSITION 2 (TYP. OF 3 SECTORS) REMOVE 3) EXISTING AT&T
- RRUS-12 IN POSITION 2 (TYP. OF 3 SECTORS) INSTALL (3) PROPOSED AT&T LTE700/LTEPCS(4X4) PANEL ANTENNAS IN POSITION (2) (TYP. OF 3 SECTORS)
 - INSTALL (3) PROPOSED AT&T RRUS4415 B25 IN POSITION 2 (TYP. OF 3 SECTORS)
- INSTALL (3) PROPOSED AT&T RRUS4426 B66 IN POSITION 1 (TYP. OF 3 SECTORS) INSTALL (3) PROPOSED AT&T

GPS Panel antennas have been installed at this site by other wireless operators. Operating parameters for these antennas considered in The antennas will be mounted on a 119-foot Monopole with centerlines 62 & 23 feet above ground level. Other appurtenances such as antennas, RRUs and hybrid cable below the antennas are not sources of RF emissions. Proposed antenna operating parameters are listed in Appendix A. this analysis are also listed in Appendix A.



Figure 1: Antenna Locations

area as depicted in Figure 1. Based on the operating parameters in Appendix A, the cumulative power density level at this location from all antennas is 0% of the FCC General Population limits. The proposed operation The panel-type antennas to be employed at this site are highly directional by design and the orientation in azimuth and mounting elevation, as documented, serves to reduce the potential to exceed MPE limits at any location other than directly in front For accessible areas at ground level, the maximum predicted power density level resulting from all AT&T Mobility operations is 14.0981% of the FCC General Population limits. Based on the operating parameters in Appendix A, the cumulative power density level at this location from all antennas is 43.1345% of the FCC General Population limits. There are no apparent inhabited buildings or structures in the immediate will not expose members of the General Public to hazardous levels of RF energy at ground level or in adjacent Power density decreases significantly with distance from any antenna. of the antennas. buildings.

the base of the Monopole to inform authorized climbers of potential conditions near the antennas. These Waterford Consultants, LLC recommends posting RF alerting signage with contact information (Caution 2B) at recommendations are depicted in Figure 2.



Figure 2: Mitigation Recommendations

Appendix A: Operating Parameters Considered in this Analysis

					Mech	Mech									Rad
					Az	DT	HBW	Length	TPO		Loss	Gain	ERP	EIRP	Center
Antenna #:	Carrier:	Manufacturer	Pattern:	Band (MHz):	(deg):	(deg):	(deg):	(ft):	(W):	Channels:	(dB):	(dBd):	(W):	(W):	(ft):
1	AT&T	QUINTEL	QD4616-7 V1 02DT	700	60	0	65	4.3	40	4	0	10.8712	1955	3208	62.0
1	AT&T	QUINTEL	QD4616-7 V1 02DT	850	60	0	61	4.3	60	2	0	10.6771	1402	2301	62.0
1	AT&T	QUINTEL	QD4616-7 V1 00DT	1900	60	0	61	4.3	40	4	0	14.3071	4314	7077	62.0
1	AT&T	QUINTEL	QD4616-7 V1 00DT	2300	60	0	51	4.3	25	4	0	15.5103	3557	5835	62.0
1	AT&T	QUINTEL	QD4616-7 V1 02DT	700	60	0	65	4.3	40	2	0	10.8712	978	1604	62.0
2	AT&T	COMMSCOPE	NNH4-65A-R6H4 02DT	700	60	0	75	4.9	40	4	0	10.56	1820	2986	62.0
2	AT&T	COMMSCOPE	NNH4-65A-R6H4 02DT	850	60	0	68	4.9	40	4	0	11.22	2119	3476	62.0
2	AT&T	COMMSCOPE	NNH4-65A-R6H4 02DT	2100	60	0	64	4.9	40	4	0	14.94	4990	8187	62.0
3	AT&T	Ericsson	SON AIR6449 NR TB 05.17.21 3700 AT&T	3700	60	0	11.7	2.8	108.4	1	0	23.45	23990	39358	23.0
4	AT&T	QUINTEL	QD4616-7 V1 02DT	700	290	0	65	4.3	40	4	0	10.8712	1955	3208	62.0
4	AT&T	QUINTEL	QD4616-7 V1 02DT	850	290	0	61	4.3	60	2	0	10.6771	1402	2301	62.0
4	AT&T	QUINTEL	QD4616-7 V1 00DT	1900	290	0	61	4.3	40	4	0	14.3071	4314	7077	62.0
4	AT&T	QUINTEL	QD4616-7 V1 00DT	2300	290	0	51	4.3	25	4	0	15.5103	3557	5835	62.0
4	AT&T	QUINTEL	QD4616-7 V1 02DT	700	290	0	65	4.3	40	2	0	10.8712	978	1604	62.0
5	AT&T	COMMSCOPE	NNH4-65A-R6H4 02DT	700	290	0	75	4.9	40	4	0	10.56	1820	2986	62.0
5	AT&T	COMMSCOPE	NNH4-65A-R6H4 02DT	850	290	0	68	4.9	40	4	0	11.22	2119	3476	62.0
5	AT&T	COMMSCOPE	NNH4-65A-R6H4 02DT	2100	290	0	64	4.9	40	4	. 0	14.94	4990	8187	62.0
6	AT&T	Ericsson	SON_AIR6449 NR TB 05.17.21 3700 AT&T	3700	290	0	11.7	2.8	108.4	1	0	23.45	23990	39358	23.0
7	AT&T	QUINTEL	QD4616-7 V1 02DT	700	170	0	65	4.3	40	4	0	10.8712	1955	3208	62.0
7	AT&T	QUINTEL	QD4616-7 V1 02DT	850	170	0	61	4.3	60	2	0	10.6771	1402	2301	62.0
7	AT&T	QUINTEL	QD4616-7 V1 00DT	1900	170	0	61	4.3	40	4	0	14.3071	4314	7077	62.0
7	AT&T	QUINTEL	QD4616-7 V1 00DT	2300	170	0	51	4.3	25	4	0	15.5103	3557	5835	62.0
7	AT&T	QUINTEL	QD4616-7 V1 02DT	700	170	0	65	4.3	40	2	0	10.8712	978	1604	62.0
8	AT&T	COMMSCOPE	NNH4-65A-R6H4 02DT	700	170	0	75	4.9	40	4	0	10.56	1820	2986	62.0
8	AT&T	COMMSCOPE	NNH4-65A-R6H4 02DT	850	170	0	68	4.9	40	4	0	11.22	2119	3476	62.0
8	AT&T	COMMSCOPE	NNH4-65A-R6H4 02DT	2100	170	0	64	4.9	40	4	0	14.94	4990	8187	62.0
9	AT&T	Ericsson	SON AIR6449 NR TB 05.17.21 3700 AT&T	3700	170	0	11.7	2.8	108.4	1	0	23.45	23990	39358	23.0
10	Verizon	QUINTEL	QS8656-5 02DT	700	80	3	61	8	40	2	0	13.15	1652	2711	39.0
10	Verizon	QUINTEL	QS8656-5 02DT	850	80	3	58	8	40	2	0	13.35	1730	2839	39.0
10	Verizon	QUINTEL	QS8656-5 02DT	1900	80	3	65	8	20	4	0	15.05	2559	4198	39.0
11	Verizon	QUINTEL	QS8656-5 02DT	700	80	3	61	8	40	2	0	13.15	1652	2711	39.0
11	Verizon	QUINTEL	QS8656-5 02DT	850	80	3	58	8	40	2	0	13.35	1730	2839	39.0
11	Verizon	QUINTEL	QS8656-5 02DT	2100	80	3	61	8	40	4	0	15.45	5612	9207	39.0
11	Verizon	QUINTEL	QS8656-5 02DT	2100	80	3	61	8	20	4	0	15.45	2806	4604	39.0
12	Verizon	ERICSSON	KRE105281-1	3500	80	0	64	0.7	5	4	0	9.36	173	283	42.6
13	Verizon	ERICSSON	SON AIR6449 NR TB 03.24.21 3700 VZW	3700	80	0	11	2.8	320	1	0	23.55	72469	118891	45.6
14	Verizon	QUINTEL	QS8656-5 02DT	700	170	0	61	8	40	2	0	13.15	1652	2711	39.0
14	Verizon	QUINTEL	QS8656-5 02DT	850	170	0	58	8	40	2	0	13.35	.1730	2839	39.0
14	Verizon	QUINTEL	QS8656-5 02DT	1900	170	. 0	65	8	20	4	0	15.05	2559	4198	39.0
15	Verizon	QUINTEL	QS8656-5 02DT	700	170	0	61	8	40	2	0	13.15	1652	2711	39.0
15	Verizon	QUINTEL	Q58000-5 UZD1	100	1 1/0	1 0	1 01	0	1 40		1 0	13.13	1002	2/11	Т.

					Mech	Mech									Rad
					Az	DT	HBW	Length	TPO		Loss	Gain	ERP	EIRP	Center
Antenna #:	Carrier:	Manufacturer	Pattern:	Band (MHz):	(deg):	(deg):	(deg):	(ft):	(W):	Channels:	(dB):	(dBd):	(W):	(W):	(ft):
15	Verizon	QUINTEL	QS8656-5 02DT	850	170	0	58	8	40	2	0	13.35	1730	2839	39.0
15	Verizon	QUINTEL	QS8656-5 02DT	2100	170	0	61	8	40	4	0	15.45	5612	9207	39.0
15	Verizon	QUINTEL	QS8656-5 02DT	2100	170	0	61	8	20	4	. 0	15.45	2806	4604	39.0
16	Verizon	ERICSSON	KRE105281-1	3500	170	0	64	0.7	5	4	0	9.36	173	283	44.5
17	Verizon	ERICSSON	SON AIR6449 NR TB 03.24.21 3700 VZW	3700	170	0	11	2.8	320	1	. 0	23.55	72469	118891	47.5
18	Verizon	QUINTEL	QS8656-5 02DT	700	310	0	61	8	40	2	0	13.15	1652	2711	39.0
18	Verizon	QUINTEL	QS8656-5 02DT	850	310	0	58	8	40	2	0	13.35	1730	2839	39.0
18	Verizon	QUINTEL	QS8656-5 02DT	1900	310	0	65	8	20	4	0	15.05	2559	4198	39.0
19	Verizon	QUINTEL	QS8656-5 02DT	700	310	0	61	8	40	2	0	13.15	1652	2711	39.0
19	Verizon	QUINTEL	QS8656-5 02DT	850	310	0	58	8	40	2	0	13.35	1730	2839	39.0
19	Verizon	QUINTEL	QS8656-5 02DT	2100	310	0	61	8	40	4	0	15.45	5612	9207	39.0
19	Verizon	QUINTEL	QS8656-5 02DT	2100	310	0	61	8	20	4.	0	15.45	2806	4604	39.0
20	Verizon	ERICSSON	KRE105281-1	3500	310	0	64	0.7	5	4	0	9.36	173	283	42.6
21	Verizon	ERICSSON	SON AIR6449 NR TB 03.24.21 3700 VZW	3700	310	0	11	2.8	320	1	0	23.55	72469	118891	45.6
22	T-Mobile	COMMSCOPE	F-65C-R1 02DT	600	0	0	60	8	30	4	0	13.6	2730	4479	52.1
22	T-Mobile	AMPHENOL	HEX336CW0000x-T00	700	0	0	36	6.1	30	2	0	13.7	1407	2308	52.1
23	T-Mobile	AMPHENOL	HEX336CW0000x-T00	1900	0	0	33	6.1	40	2	0	16.4	3492	5729	52.1
23	T-Mobile	AMPHENOL	HEX336CW0000x-T00	2100	0	0	34	6.1	40	2	.0	16.7	3742	6139	52.1
24	T-Mobile	COMMSCOPE	F-65C-R1 02DT	600	120	0	60	8	30	4	0	13.6	2730	4479	52.1
24	T-Mobile	AMPHENOL	HEX336CW0000x-T00	700	120	0	36	6.1	30	2	0	13.7	1407	2308	52.1
25	T-Mobile	AMPHENOL	HEX336CW0000x-T00	1900	120	0	33	6.1	40	2	0	16.4	3492	5729	52.1
25	T-Mobile	AMPHENOL	HEX336CW0000x-T00	2100	120	0	34	6.1	40	2	0	16.7	3742	6139	52.1
26	T-Mobile	COMMSCOPE	F-65C-R1 02DT	600	240	0	60	8	30	4	0	13.6	2730	4479	52.1
26	T-Mobile	AMPHENOL	HEX336CW0000x-T00	700	240	0	36	6.1	30	2	0	13.7	1407	2308	52.1
27	T-Mobile	AMPHENOL	HEX336CW0000x-T00	1900	240	0	33	6.1	40	2	0	16.4	3492	5729	52.1
27	T-Mobile	AMPHENOL	HEX336CW0000x-T00	2100	240	0	34	6.1	40	2	0,	16.7	3742	6139	52.1

Notes: Table depicts recommended operating parameters for AT&T Mobility proposed operations. Co-located antenna parameters based on industry standards.



COUNTY OF SAN MATEO - PLANNING AND BUILDING DEPARTMENT

ATTACHMENT F

Attachment A

County of San Mateo Planning and Building Department

FINDINGS AND CONDITIONS OF APPROVAL

Hearing Date: May 23, 2012 Permit or Project File Number: PLN 2004-00106

Prepared By: Summer Burlison Project Planner

Adopted By: Planning Commission

FINDINGS

Regarding the Negative Declaration, Found:

- That the Negative Declaration is complete, correct and adequate, and prepared in accordance with the California Environmental Quality Act and applicable State and County Guidelines.
- presented and considered at the public hearing, there is no substantial evidence That, on the basis of the Initial Study, comments received hereto, and testimony that the project will have a significant effect on the environment. 3
- That the Negative Declaration reflects the independent judgment of San Mateo County. 3
- Mitigation Monitoring and Reporting Plan in conformance with the California Public owner and placed as conditions on the project have been incorporated into the That the mitigation measures in the Negative Declaration and agreed to by the Resources Code Section 21081.6. 4.

Regarding the Use Permit, Found:

facility, no additional traffic will be generated, and the amendment will not intensify Furthermore, the site will continue to require only minimal routine service visits of the otherwise non-staffed That the establishment, maintenance and/or conducting of the use will not, under injurious to property or improvements in said neighborhood, since the proposed the circumstances of the particular case, be detrimental to the public welfare or amendment will not exceed FCC public exposure limits. the use of the property. 5

Jimmy Stillman, Modus-Corp Inc. May 29, 2012 Page 4

- That the project is necessary for the public health, safety, convenience or welfare by by the added cellular coverage will outweigh any impact caused by the over-height cause a detriment to the public health or safety. In addition, the benefits provided enhancing and increasing the capacity and network coverage to the surrounding suggest that the operation or proposed modification to this facility has or would agencies, including emergency services. Furthermore, there is no evidence to area to accommodate the growing demand from private citizens and public 6
- That the use permit to exceed the height limitations of the zoning district, as requested by the applicant, is necessary in order to reach the objective coverage 7

Regarding the Architectural Review, Found:

design, site relationship and aesthetic considerations to minimize the appearance of utilities in scenic corridors. The scale of AT&T's proposed modifications, in context Edgewood Road and Interstate 280, and equipment mounting height on the tower, with the PG&E tower and surrounding area, distance from public viewpoints along That the proposed project is in compliance with the architectural design standards with the applicable Genera Plan Visual Quality Policies related to promoting good for the Junipero Serra (I-280) State Scenic Corridor, as evidenced by compliance the proposed project will not create a significant visual impact or change to the ∞

CONDITIONS OF APPROVAL

Current Planning Section

- approved by the Planning Commission on May 23, 2012. Minor modifications to the The approval applies only to the proposal as described in this report and materials consistent with the intent of and in substantial conformance with this approval project may be approved by the Community Development Director if they are
- months prior to expiration to the Planning and Building Department and shall be shall expire on May 23, 2022. Renewal of this permit shall be applied for six (6) The use permit shall be valid for ten (10) years from the date of final approval, accompanied by the renewal application and fees applicable at that time S
- Any change in use or intensity not already approved shall require an amendment to the use permit. Amendment to this use permit requires an application for amendment, payment of applicable fees, and consideration at a public hearing. რ.

- during the life of this project, the applicant shall present a redesign incorporating this any parties that have expressed an interest. This installation shall be removed in its technology into the project for review by the Community Development Director, and If a less visually obtrusive/reduced antenna technology becomes available for use entirety at that time when this technology becomes obsolete or this facility is no onger needed. 4.
- required license is ever revoked, the applicant shall inform the Planning Department bodies for the operation of the subject facility at this site. The applicant shall supply the Planning Department with evidence of such licenses and registrations. If any Federal Communications Commission (FCC) and any other applicable regulatory The applicant shall maintain all necessary licenses and registrations from the of the revocation within ten (10) days of receiving notice of such revocation. 5
- The applicant shall not enter into a contract with the landowner or lessee which reserves for one company exclusive use of the tower structure or the site for telecommunication facilities. 6.
- operator of the facility shall notify the Planning Department upon abandonment of This facility and all equipment associated with it shall be removed in its entirety revoked or if the facility is abandoned or no longer needed. The owner and/or by the applicant within ninety (90) days if the FCC license and registration are 7.
- munication facilities shall not be lighted or marked unless required by the FCC or Federal Aviation Administration (FAA). There shall be no external lighting associated with this use. Wireless telecomœ.
- observed holiday. Noise levels produced by construction activities shall not exceed 7:00 a.m. to 6:00 p.m., Monday through Friday, and 9:00 a.m. to 5:00 p.m. on Saturday. Construction activities will be prohibited on Sunday and any nationally All construction activities associated with the proposed project shall be limited to 80-dBA at any one moment. о О
- This approved installation is to be dismantled and removed in its entirety from the property at that time when this technology becomes obsolete or this facility is no 10.
- The applicant shall maintain the equipment enclosure fencing in good condition and equipment cabinets. Any repairs and/or maintenance to the fence shall be of like perform repairs as necessary to serve its function as a screening device for the color and materials. 7.

- and/or colors. Paint colors shall be subject to the review and approval by the Community Development Director. The applicant shall submit photos to the Current The antennas and all associated tower-mounted Planning Section for color verification after the applicant has painted the antennas Prior to the issuance of a building permit, the applicant shall submit color samples Furthermore, all associated facility equipment shall be of non-reflective materials equipment shall be painted gray to match the existing PG&E tower and the GPS antenna shall be painted to match the fence and/or surrounding environment. and equipment the approved colors, but before a final building inspection is for the antennas and equipment. scheduled. 12.
- A building permit shall be issued prior to the start of any construction work associated with this amendment approval. 13.
- Any necessary utilities leading to, or associated with, the facility shall be placed underground. 4.
- Any future modifications to the approved facility or amendments to the use permit for this facility shall require written authorization from the Midpeninsula Regional Open Space District. 15.
- Appropriate signs shall be posted at the base of the tower climbing ladder to warn Consulting. The applicant shall submit photos to the Current Planning Section for verification after the required signage has been posted, but before a final building workers at the site of the potential risks of RF exposure, as required by EBI inspection is scheduled. 16.
- diameter equal to or greater than 12 inches as measured 4.5 feet above the ground This permit does not allow for the removal of any trees. Removal of any tree with a shall require a separate tree removal permit. 17.
- The applicant shall submit the following to the Current Planning Section: Within four (4) working days of the final approval date of this permit, the applicant shall pay an environmental filing fee of \$2,101.50, as required under Fish and Game Code Section 711.4, plus a \$50.00 recording fee. Thus, the applicant shall submit a check in the total amount of \$2,151.50, made payable to San Mateo County, to the project planner to file with the Notice of Determination. <u>1</u>8

Building Inspection Section

The applicant shall apply for and obtain a building permit prior to any construction activity related to this project approval.

Jimmy Stillman, Modus-Corp Inc. May 29, 2012 Page 7

San Mateo County Fire Department

- Portable fire extinguishers with a minimum rating of 2A-10BC are required to be Contact a licensed/certified fire extinguisher company for proper placement of the required extinguishers. placed throughout your project. 20.
- All buildings that have a street address shall have the number of that address on the contrasting in color to their background and shall be no less than 4 inches in height, building, mailbox, or other type of sign at the driveway entrance in such a manner that the number is easily and clearly visible from either direction of travel from the street. An address sign shall be placed at each break of the road where deemed applicable by the San Mateo County Fire Department. Numerals shall be and have a minimum 1/2-inch stroke. 21.
- Any chimney or woodstove outlet shall have installed onto the opening thereof an approved (galvanized) spark arrester of a mesh with an opening no larger than 1/2 inch in size, or an approved spark arresting device. ä. 22.
- any structure. This is not a requirement nor an authorization for the removal of live trees. Remove that flammable portion of any tree which extends within 10 firebreak made by removing and clearing away flammable vegetation for a distance of not less than 30 feet and up to 100 feet around the perimeter of all feet of the outlet of any chimney or stovepipe, or within 5 feet of any portion of structures or to the property line, if the property line is less than 30 feet from Maintain around and adjacent to such buildings or structures a fuelbreak/ any buildings or structures. þ.
- Remove that dead or dying portion of any tree which extends over the roofline of any structure. ပ
- All dead-end roadways shall be terminated by a turnaround bulb of not less than 96 feet in diameter. 23.
- measured by an approved access route around the exterior of the building or facility. minimum of 26 feet is required for a minimum of 20 feet on each side of the hydrant. road access shall be certified by an engineer as to the compaction and weight it will Grades over 15% shall be paved and no grade shall be over 20%. When gravel roads are used, it shall be Class 2 base or equivalent compacted to 95%. Gravel apparatus weighing 75,000 lbs. Where a fire hydrant is located in the access, a Fire Department access shall be to within 150 feet of all exterior portions of the facility and all portions of the exterior walls of the first story of the buildings as This access shall be provided from a publicly maintained road to the property. Access shall be 20 feet wide, all-weather surface, and able to support a fire 24.

Jimmy Stillman, Modus-Corp Inc. May 29, 2012 Page 8 All San Mateo County Fire Department conditions shall be maintained at all times for the life of this use permit. 25.